Mapping HIV Prevention and Treatment in Los Angeles County

A Countywide Snapshot of Publicly-funded Testing, Prevention, and Treatment

Section II: HIV Counseling and Testing

March 2009



Los Angeles County Department of Public Health

Jonathan E. Fielding, M.D., M.P.H., M.B.A. Director of Public Health and Health Officer

Jonathan E. Freedman Chief Deputy

Office of AIDS Programs and Policy

Mario J. Pérez Director

Michael Green, Ph.D., M.H.S.A. Division Chief, Planning and Research Division

Mike Janson, M.P.H. Chief Research Analyst, Planning and Research Division

Jacqueline Rurangirwa, M.P.H Epidemiologist, Planning and Research Division

Ricardo Contreras, M.P.H. Research Analyst III, Planning and Research Division

Suggested Citation: Office of AIDS Programs and Policy, Los Angeles County Department of Public Health, Mapping HIV Prevention and Treatment in Los Angeles County: A Countywide Snapshot of Publicly-funded Testing, Prevention, and Treatment, March 2009, 1-X.

Section II: HIV Counseling and Testing

- Map Title
- 43 City of Los Angeles New HIV-positive Tests by Zip Code (2007)
- 44 City of Los Angeles High-risk HIV-negatives by Zip Code (2007)
- 45 New HIV Positive Tests by Zip Code of Residence, Calendar Year 2007
- 46 New HIV Positive Tests by Zip Code of Residence, (Jan-Jun 2008)
- 47 New HIV Positive Tests by Zip Code of Testing Site, (Jan-Jun 2008)
- 48 HIV Counseling & Testing Sites (2008)
- 49 HIV Counseling and Testing Week Target Zip Codes (2007)
- 50 HIV Counseling and Testing Week Target Zip Codes (2008)
- 51 High-risk Zip Codes, HIV Prevention Plan (2009-2013)
- 52 Meth Use by Service Planning Area (SPA) of Residence and Target Population Los Angeles County, February 2007
- 53 Meth Use by Service Planning Area (SPA) of Residence and Target Population Los Angeles County, February 2008







Map Title

- 54 New Positive HIV Tests by Zip Code of Residence by Planning Area (SPA), Calendar Year 2007
- New Positive HIV Tests by Zip Code of Residence and HIV Counseling and Testing Sites (SPA 1), Calendar Year 2007, Los Angeles County
- New Positive HIV Tests by Zip Code of Residence and HIV Counseling and
 Testing Sites (SPA 1), January June, 2008, Los Angeles County
- 57 New Positive HIV Tests by Zip Code of Residence and HIV Counseling and Testing Sites (SPA 2), Calendar Year 2007,Los Angeles County
- New Positive HIV Tests by Zip Code of Residence and HIV Counseling and
 Testing Sites (SPA 2), January June, 2008, Los Angeles County
- New Positive HIV Tests by Zip Code of Residence and HIV Counseling and Testing Sites (SPA 3), Calendar Year 2007, Los Angeles County
- New Positive HIV Tests by Zip Code of Residence and HIV Counseling and Testing Sites (SPA 3), January - June, 2008, Los Angeles County
- 61 New Positive HIV Tests by Zip Code of Residence and HIV Counseling and Testing Sites (SPA 4), Calendar Year 2007, Los Angeles County
- New Positive HIV Tests by Zip Code of Residence and HIV Counseling and Testing Sites (SPA 4), January - June, 2008, Los Angeles County
- New Positive HIV Tests by Zip Code of Residence and HIV Counseling and Testing Sites (SPA 5), Calendar Year 2007, Los Angeles County
- New Positive HIV Tests by Zip Code of Residence and HIV Counseling and Testing Sites, (SPA 5); January - June, 2008, Los Angeles County
- New Positive HIV Tests by Zip Code of Residence and HIV Counseling and Testing Sites, (SPA 6); Calendar Year 2007, Los Angeles County

























Map Title

66 New Positive HIV Tests by Zip Code of Residence and HIV Counseling and Testing Sites (SPA 6), January - June, 2008, Los Angeles County

New Positive HIV Tests by Zip Code of Residence and HIV Counseling and Testing Sites (SPA 7), Calendar Year 2007, Los Angeles County

- New Positive HIV Tests by Zip Code of Residence and HIV Counseling and Testing Sites (SPA 7), January - June, 2008, Los Angeles County
- New Positive HIV Tests by Zip Code of Residence and HIV Counseling andTesting Sites (SPA 8), Calendar Year 2007, Los Angeles County
- New Positive HIV Tests by Zip Code of Residence and HIV Counseling and Testing Sites (SPA 8), January - June, 2008, Los Angeles County
- New Positive HIV Tests by Zip Code of Residence and HIV Counseling and Testing Sites, Supervisorial District 2, Calendar Year 2007



Background

Geographic Information Systems (GIS) are an important tool in the planning for public health services. The Office of AIDS Programs and Policy (OAPP), Planning & Research Division has been developing maps using GIS technology since 2004. These maps have been used in conjunction with other data sources to evaluate HIV prevention and care services in Los Angeles County. In addition, OAPP has been working collaboratively with the Public Health GIS Users Group (GISUG) to share information and best practices. As a result, OAPP has developed a number of maps which display HIV testing and treatment services data.

OAPP has three sources of geographic data: HIV counseling & Testing (HCT), HIV care services, and the Los Angeles Coordinated HIV Needs Assessment (LACHNA).

HIV Counseling & Testing

As of 2009, zip code-level geographic data are available for residence of individual testers and addresslevel for testing site for all OAPP-funded HIV tests. Discussions regarding the feasibility and benefit of collecting these data at the census tract level are ongoing. Geographic data collected from HCT have been used to prioritize services in the Los Angeles County HIV Prevention Plan (2009-2013)¹, to strategize targeted testing efforts including HIV Counseling and Testing Week², and to evaluate current services.

HIV Care Services

Geographic data are collected at the address level for both client residence and service provider sites. While address-level data are used within Planning & Research division to evaluate and prioritize services, they are not available to the public. Maps and geographic data shared with the public and included in this report do not include confidential client-level data. Geographic data collected from HIV care services have been used to evaluate services and to plan for future services across the County.

LACHNA

LACHNA was a large-scale needs assessment conducted in 2007 and 2008 to assess HIV risk, service utilization, and service barriers among persons either at risk for HIV or currently living with HIV/AIDS. LACHNA was a pilot in collecting small-area geographic data for the purposes of planning and prioritizing services as well as for conducting spatial analysis. Geographic data collected in LACHNA include census-tract level data for respondent residence, HIV care provider (for HIV-positive respondents), work location, and main hang-out. These data are currently being analyzed. Preliminary analyses have been used in the development of the Los Angeles County HIV Prevention Plan (2009-2013)¹, as well as planning for 2008 HIV Counseling and Testing Week.

Map Features

Maps which feature Los Angeles County are drawn at 1:600,000 scale and may not have labels for small features such as service delivery sites or geographical areas including zip code and census tracts. However, the resolution of these features will display on larger sized documents such as presentation posters. Maps detailing smaller geographic areas show more detailed features including zip code and site labels. Additional detail is available on request. To protect confidentiality, client-level detail is not displayed and aggregate data is not displayed for geographic areas where 5 or less individuals or tests are contained. All maps include a legend and data source.

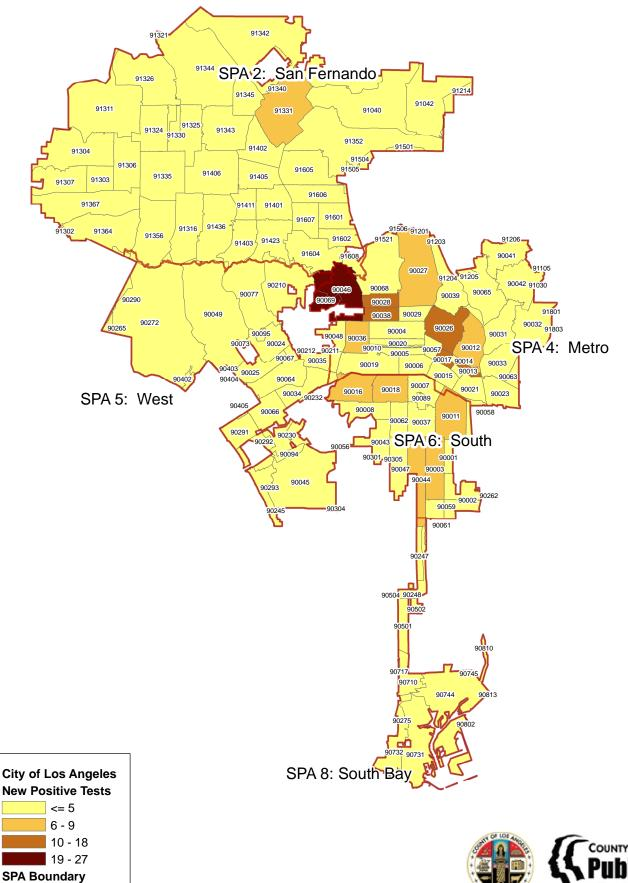
¹ Los Angeles County HIV Prevention Plan (2009-2013), http://publichealth.lacounty.gov/aids/PreventionPlan.htm

² HIV Counseling and Testing Annual Report, 2007, http://publichealth.lacounty.gov/aids/reports/HCTCY2007ReportFinal.pdf

Data Requests

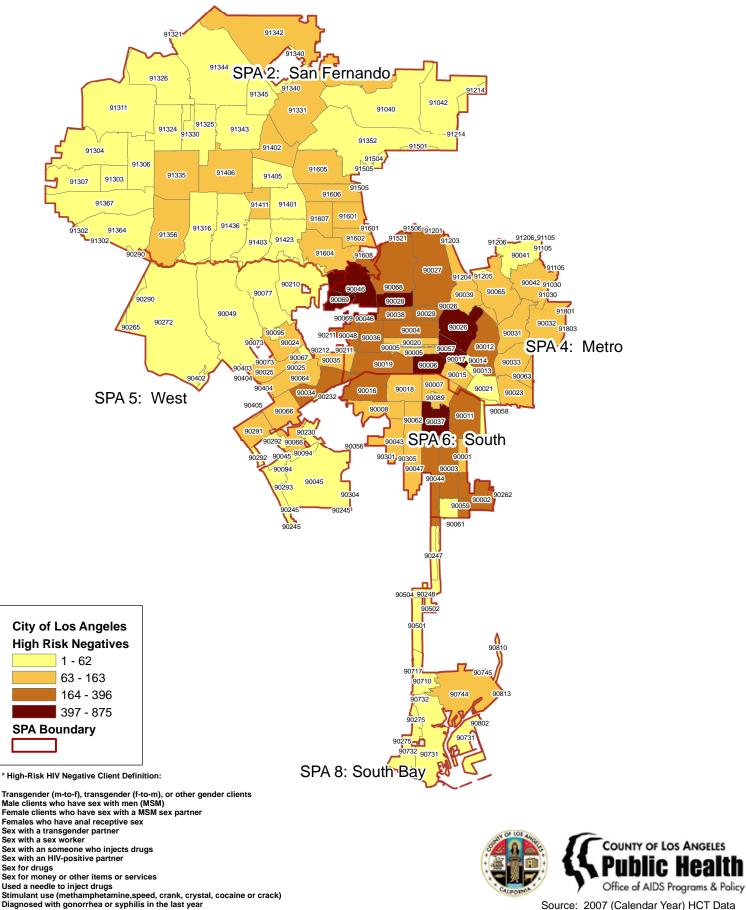
The maps in this report have been included for public consumption. Additional maps and map layers are available upon request. These requests should be submitted using OAPP's request form, available online at http://publichealth.lacounty.gov/aids/reports/ExternalDataRequestForm.pdf. Questions regarding OAPP's GIS activities should be directed to Mike Janson, MPH, Chief Research Analyst, mjanson@ph.lacounty.gov.

City of Los Angeles New HIV-positive Tests by Zip Code (2007)



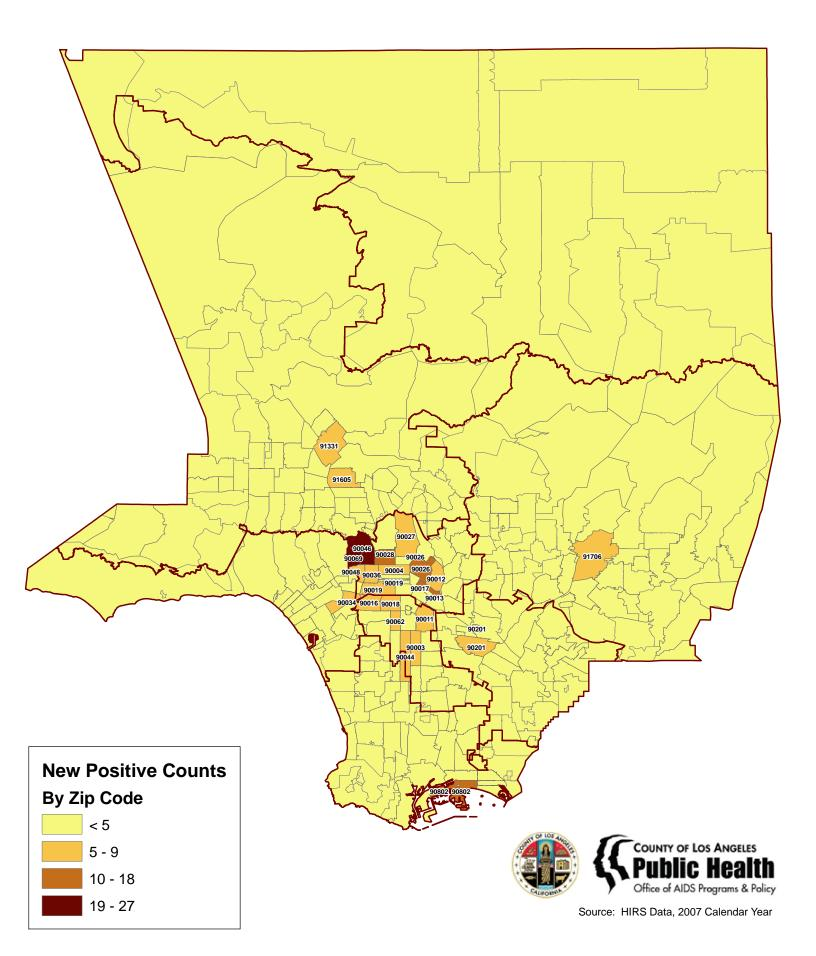


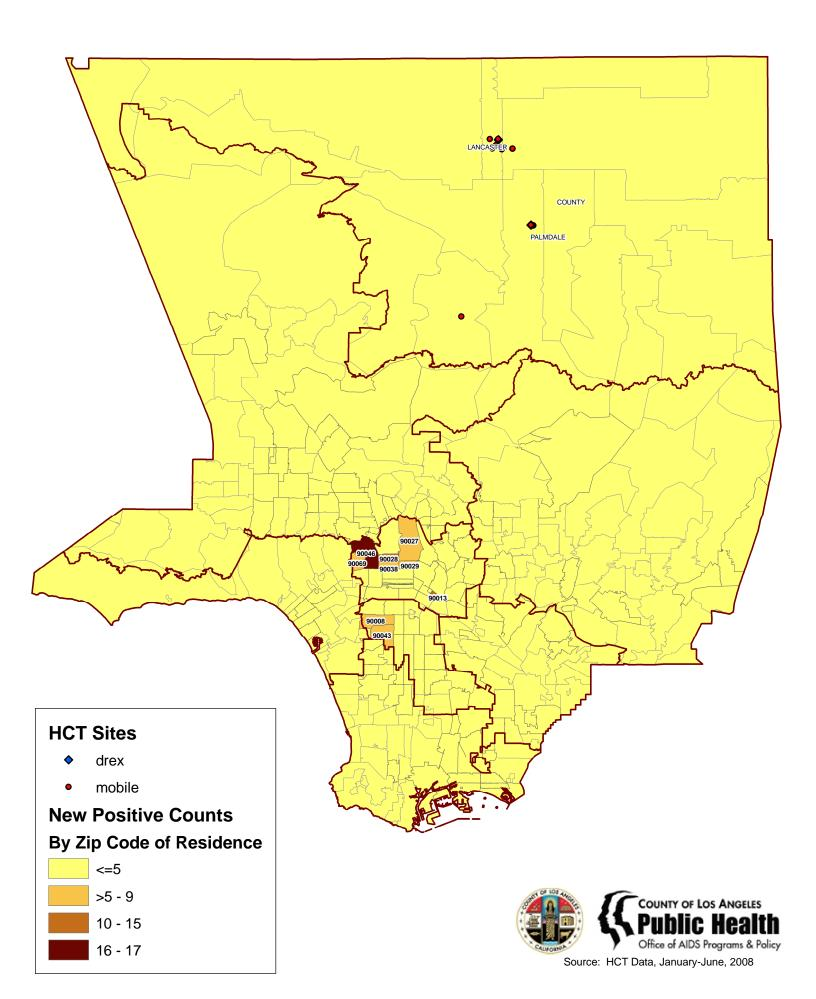
City of Los Angeles High-risk HIV-negatives by Zip Code (2007)*

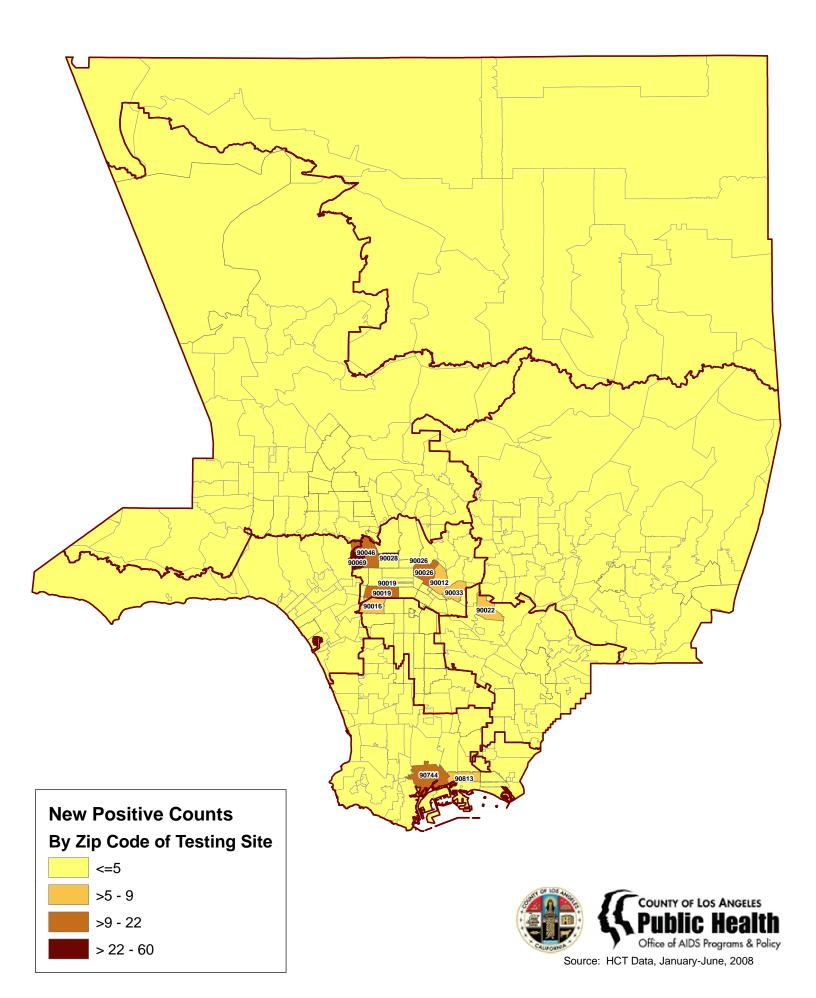


Source: 2007 (Calendar Year) HCT Data

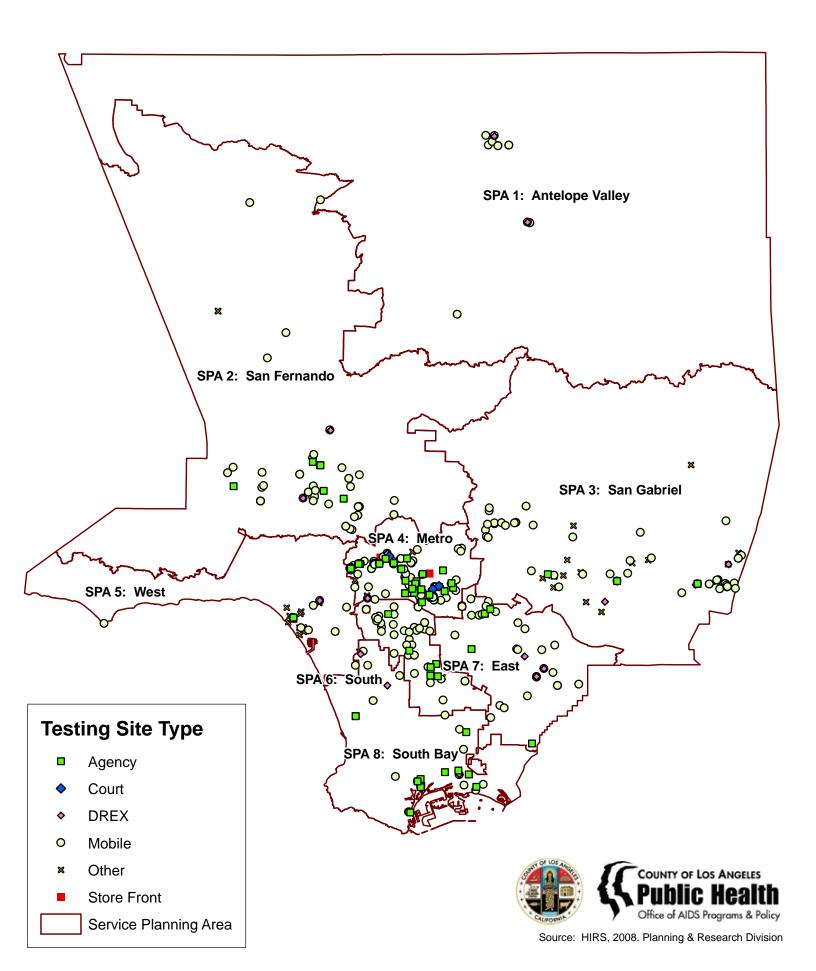
New HIV Positive Tests by Zip Code of Residence Calendar Year 2007

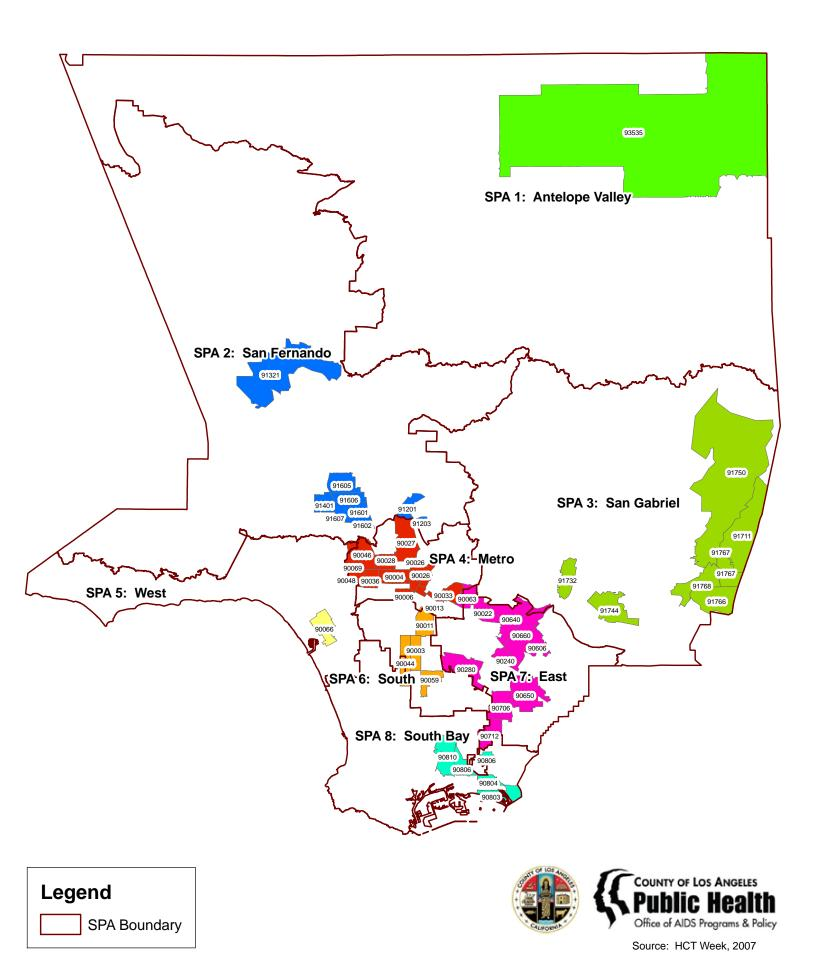


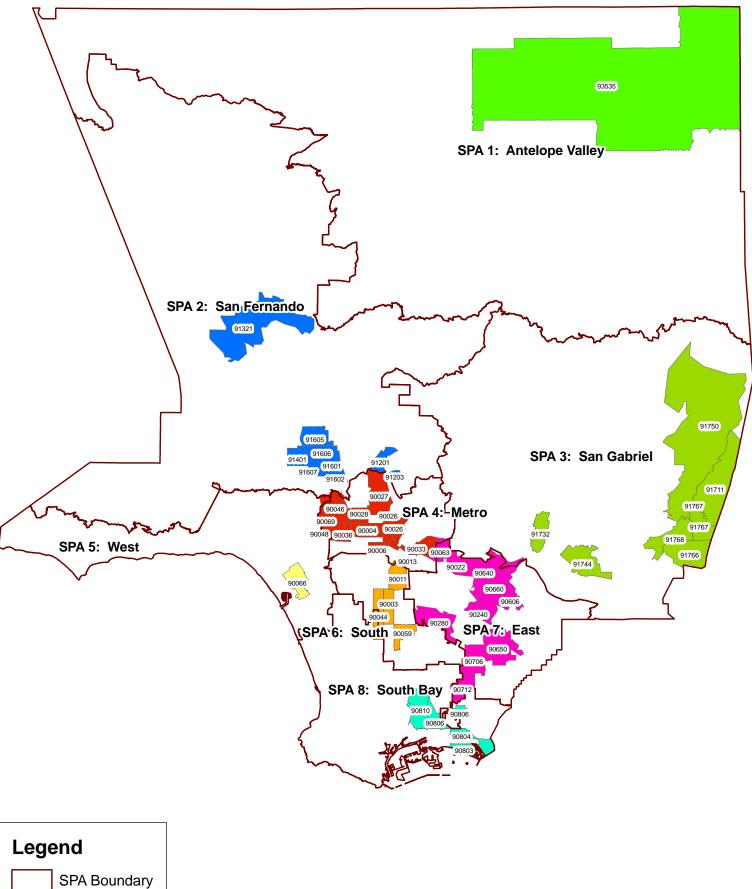


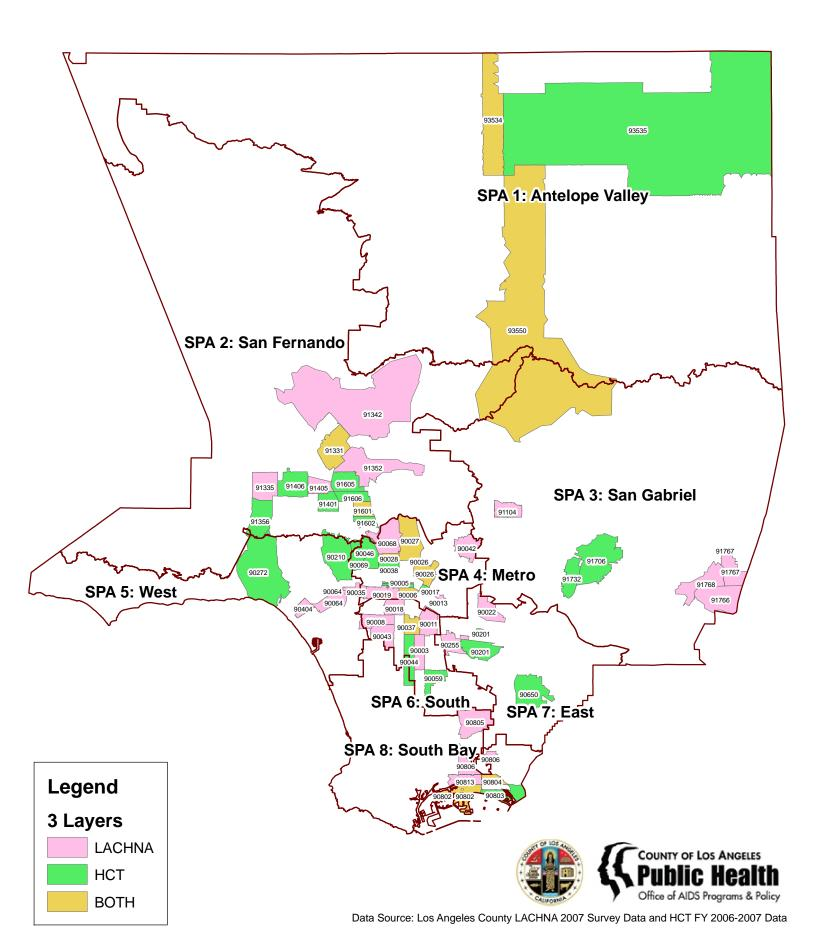


HIV Counseling & Testing Sites, 2008 Los Angeles County

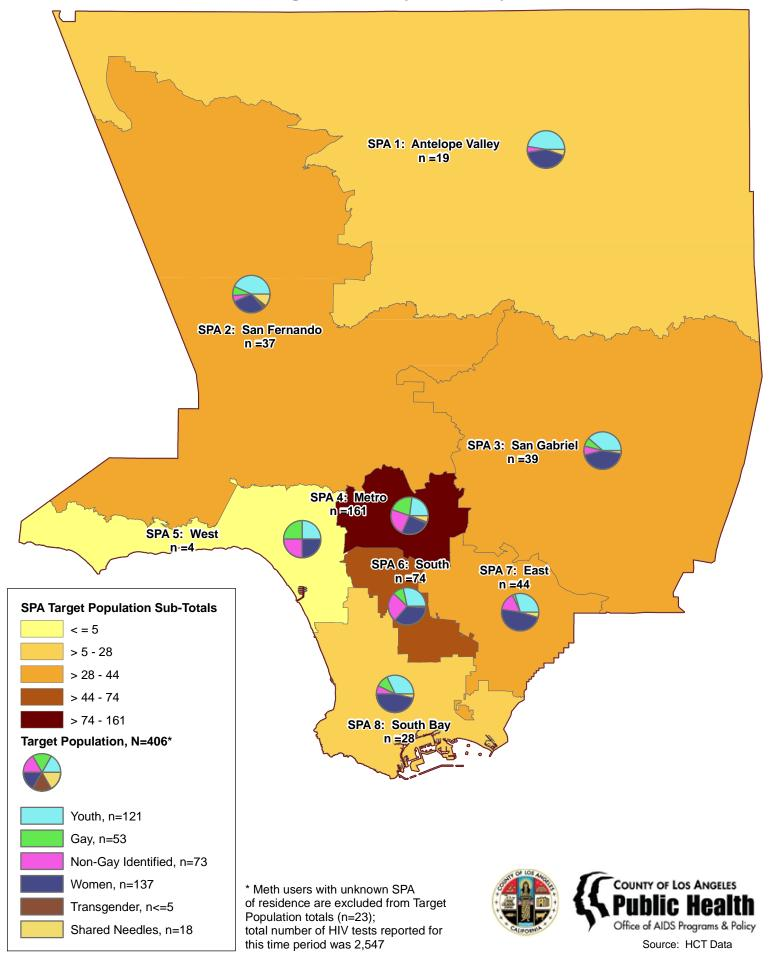




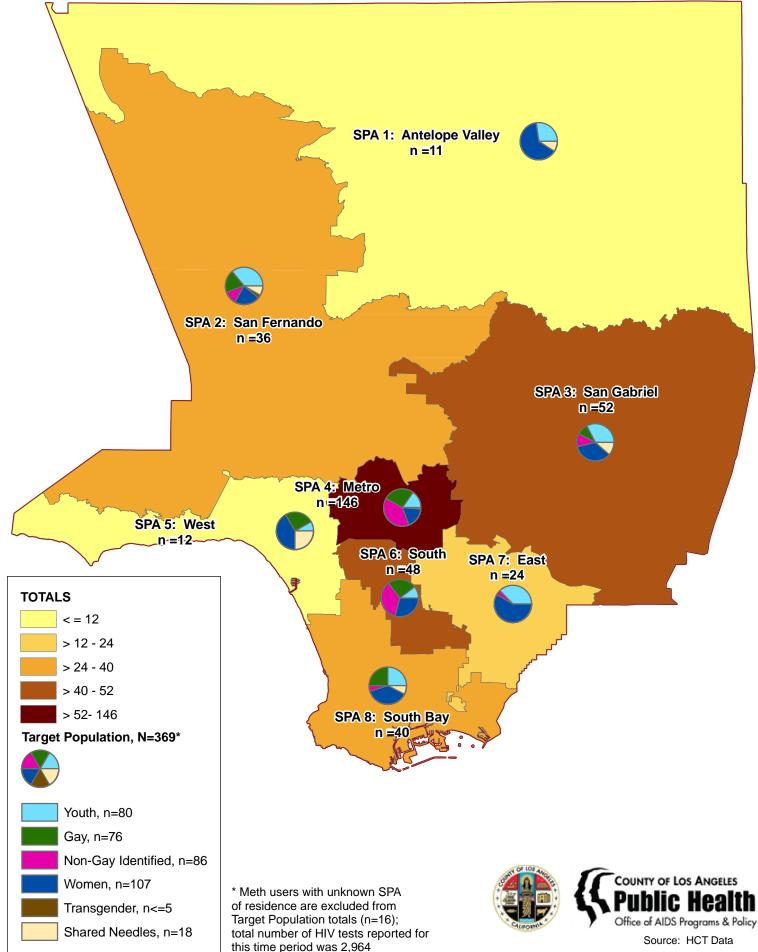




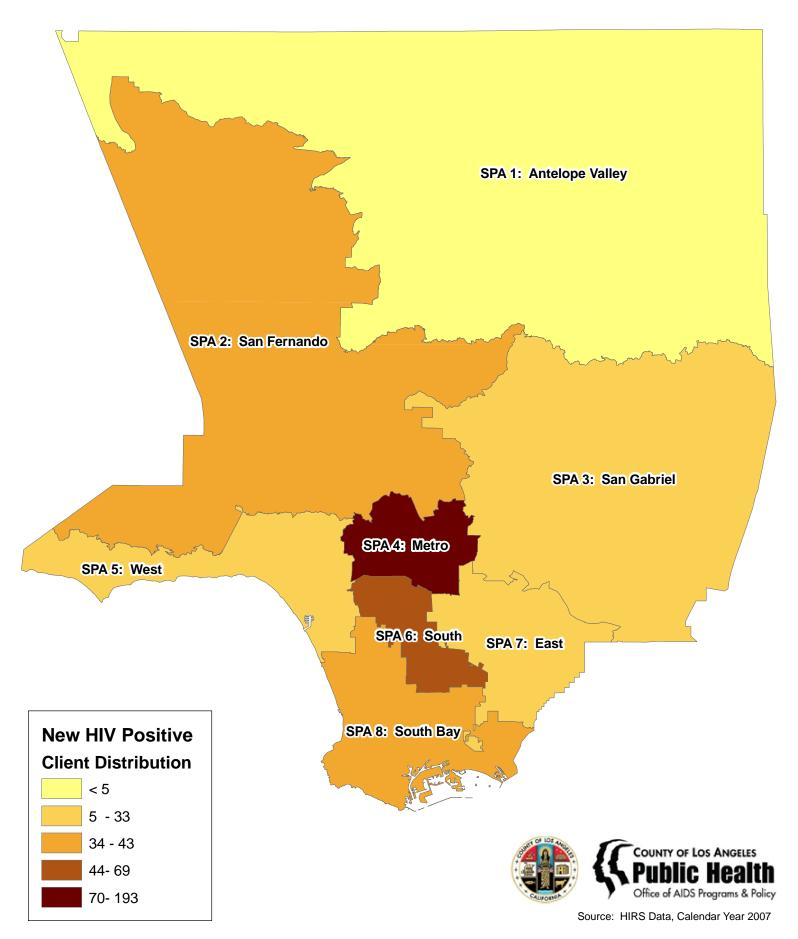
Meth Use by Service Planning Area (SPA) of Residence and Target Population Los Angeles County, February 2007



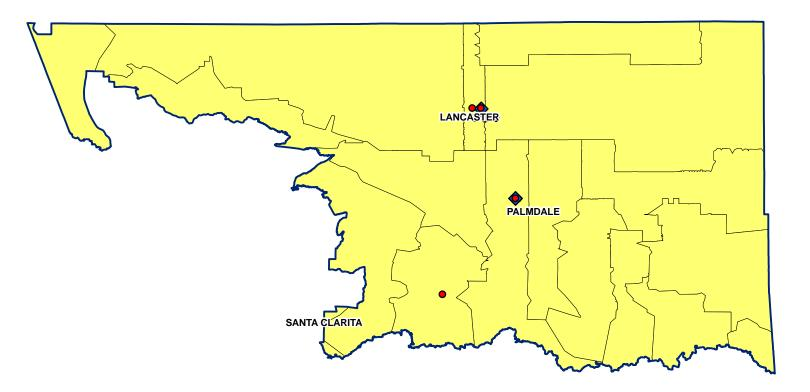
Meth Use by Service Planning Area (SPA) of Residence and Target Population Los Angeles County, February 2008

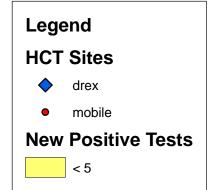


New Positive HIV Tests by Zip Code of Residence by Service Planning Area (SPA) Calendar Year 2007



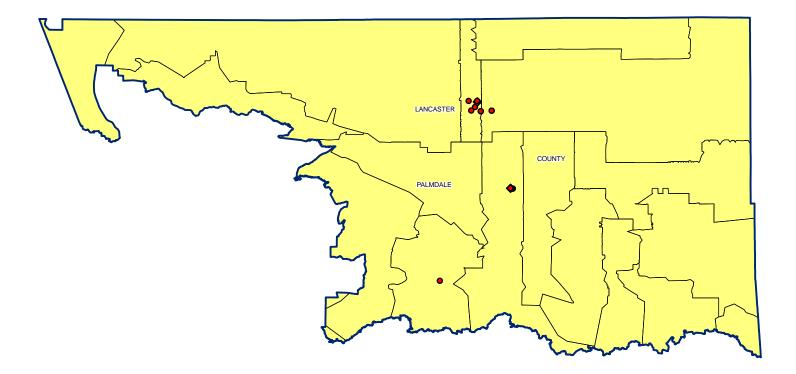
New Positive HIV Tests by Zip Code of Residence and HIV Counseling and Testing Sites (SPA 1) Calendar Year 2007 Los Angeles County

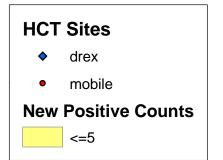






New Positive HIV Tests by Zip Code of Residence and HIV Counseling and Testing Sites (SPA 1) January - June, 2008 Los Angeles County

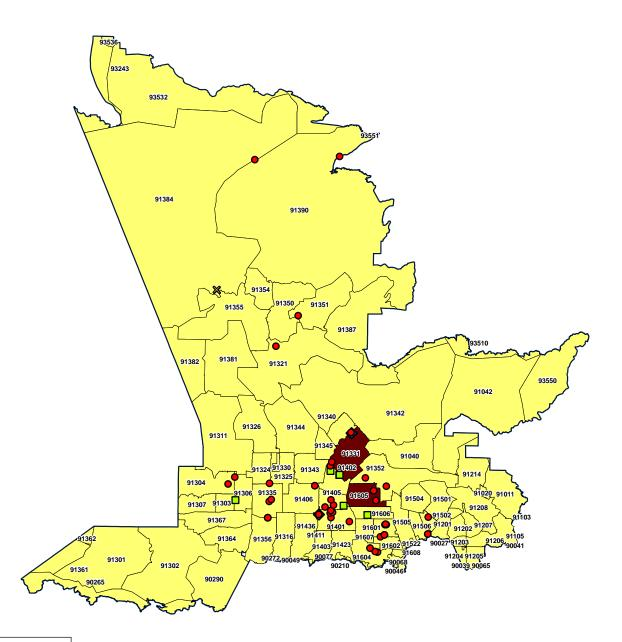




COUNTY OF LOS ANGELES Public Health Office of AIDS Programs & Policy Source: HCT Data, January-June, 2008

* New HIV Positive Tests reported by Zip Code of Residence

New Positive HIV Tests by Zip Code of Residence and HIV Counseling and Testing Sites (SPA 2) Calendar Year 2007 Los Angeles County

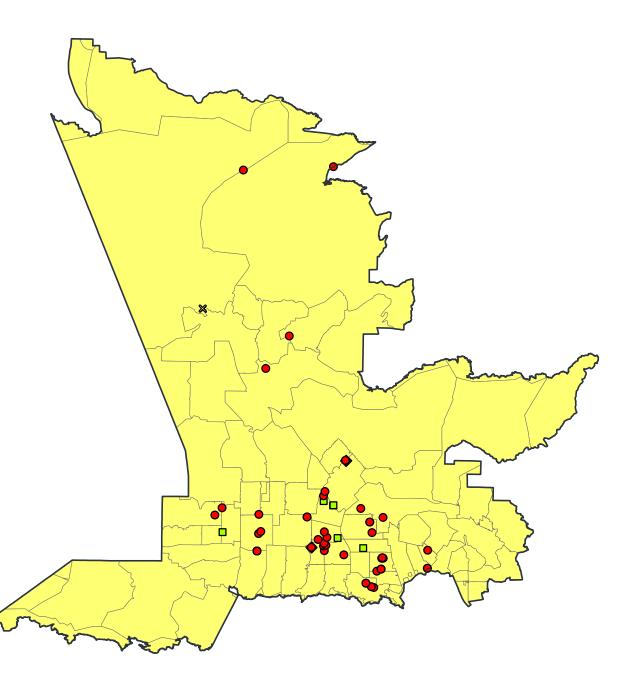


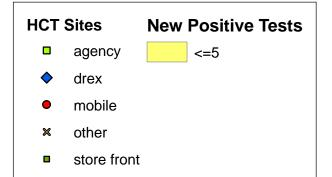
Legend HCT Sites agency agency drex mobile x other c store front New Positive Tests ≤ 5 > = 5



57

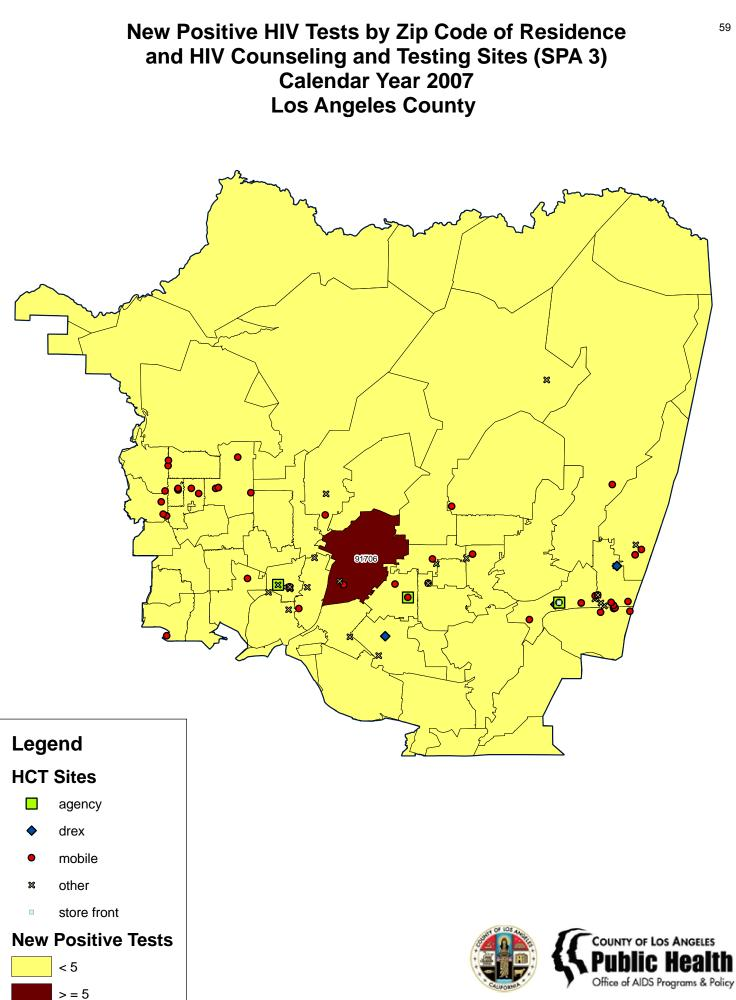
New Positive HIV Tests by Zip Code of Residence and HIV Counseling and Testing Sites (SPA 2) January - June, 2008 Los Angeles County

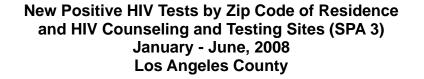


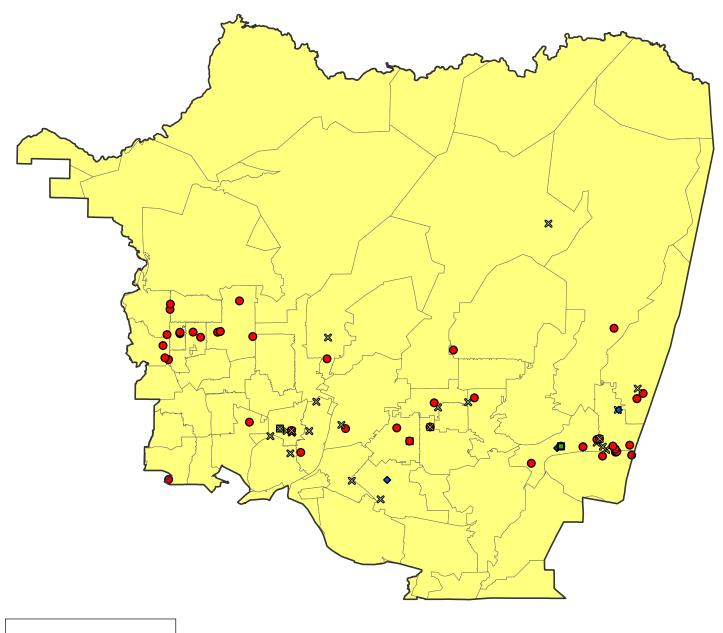




* New HIV Positive Tests reported by Zip Code of Residence







HCT Sites

- agency
- × other
- drex
- mobile
- store front

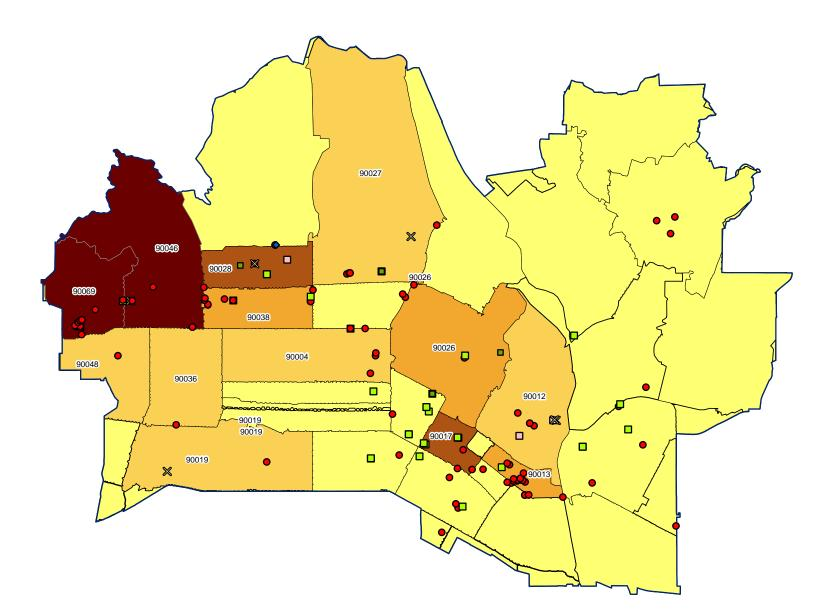
<=5

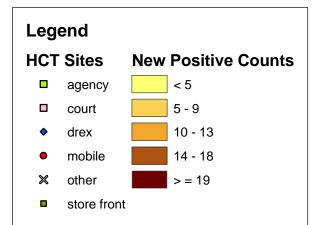
New Positive Tests



^{*} New HIV Positive Tests reported by Zip Code of Residence

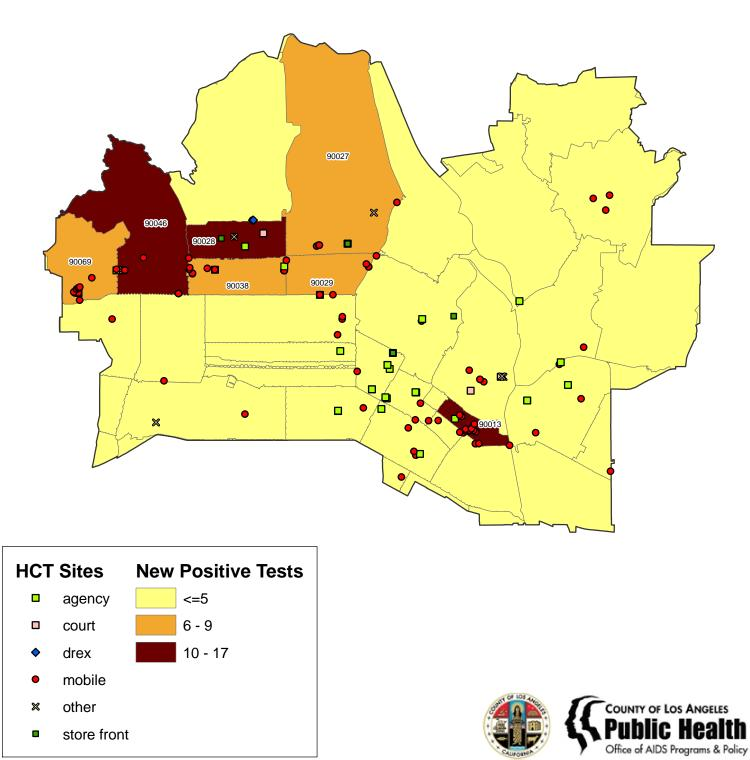
New Positive HIV Tests by Zip Code of Residence and HIV Counseling and Testing Sites (SPA 4) Calendar Year 2007 Los Angeles County







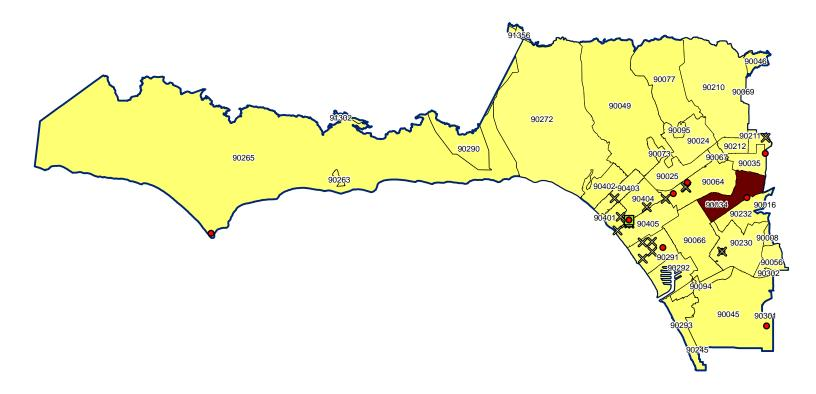
New Positive HIV Tests by Zip Code of Residence and HIV Counseling and Testing Sites (SPA 4) January - June, 2008 Los Angeles County




* New HIV Positive Tests reported by Zip Code of Residence

Source: HCT Data, January-June, 2008

New Positive HIV Tests by Zip Code of Residence and HIV Counseling and Testing Sites (SPA 5) Calendar Year 2007 Los Angeles County

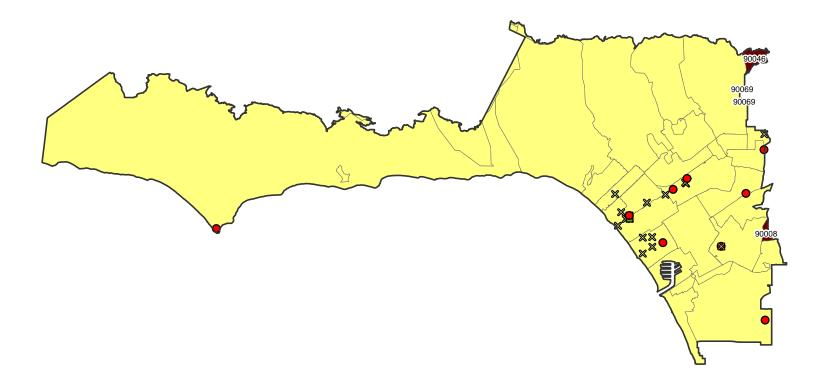






63

New Positive HIV Tests by Zip Code of Residence and HIV Counseling and Testing Sites (SPA 5); January - June, 2008 Los Angeles County





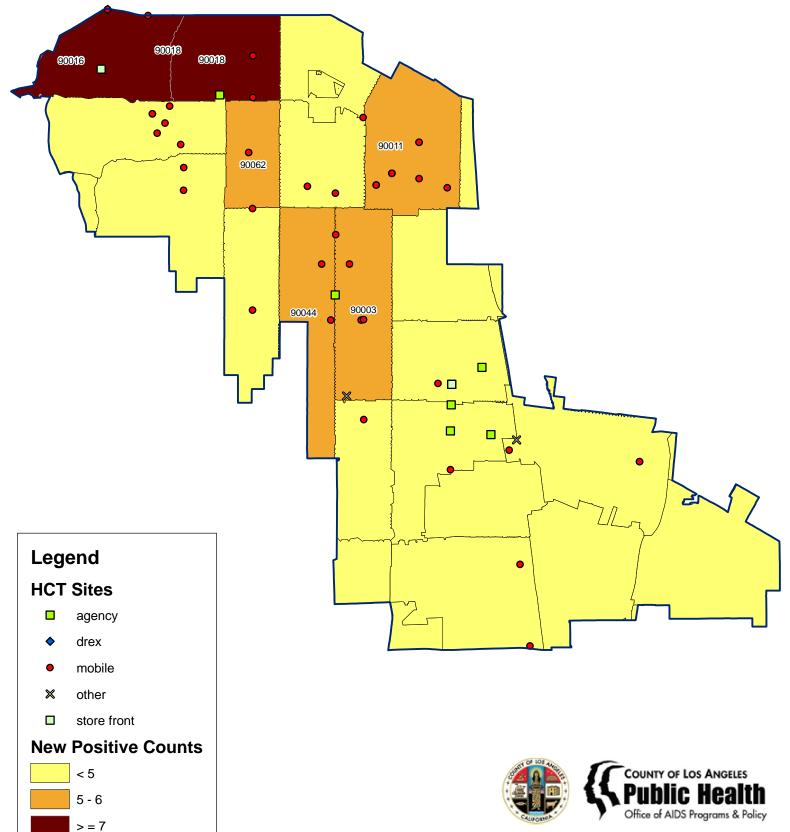
COUNTY OF LOS ANGELES Public Health Office of AIDS Programs & Policy

Source: HCT Data, January-June, 2008

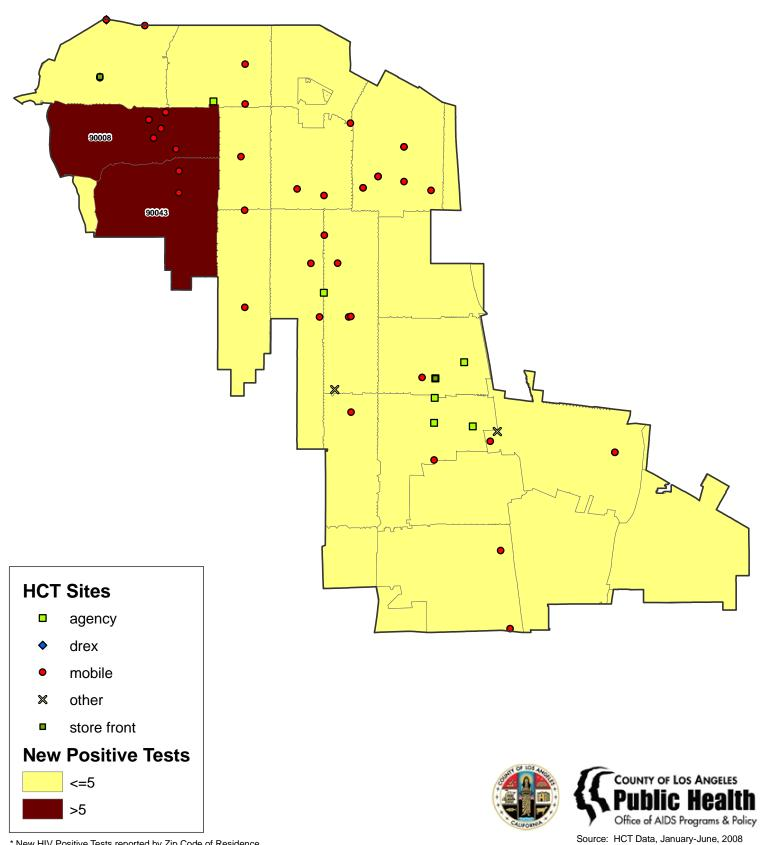
64

* New HIV Positive Tests reported by Zip Code of Residence

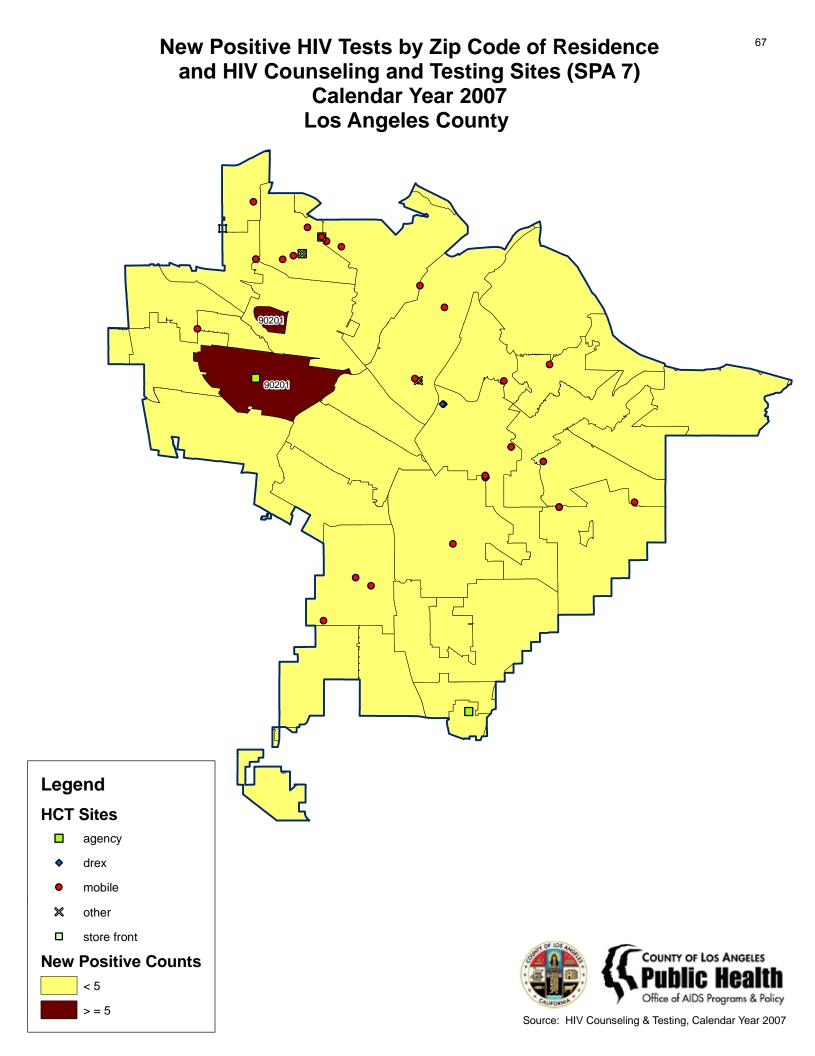
New Positive HIV Tests by Zip Code of Residence and HIV Counseling and Testing Sites (SPA 6) Calendar Year 2007 Los Angeles County

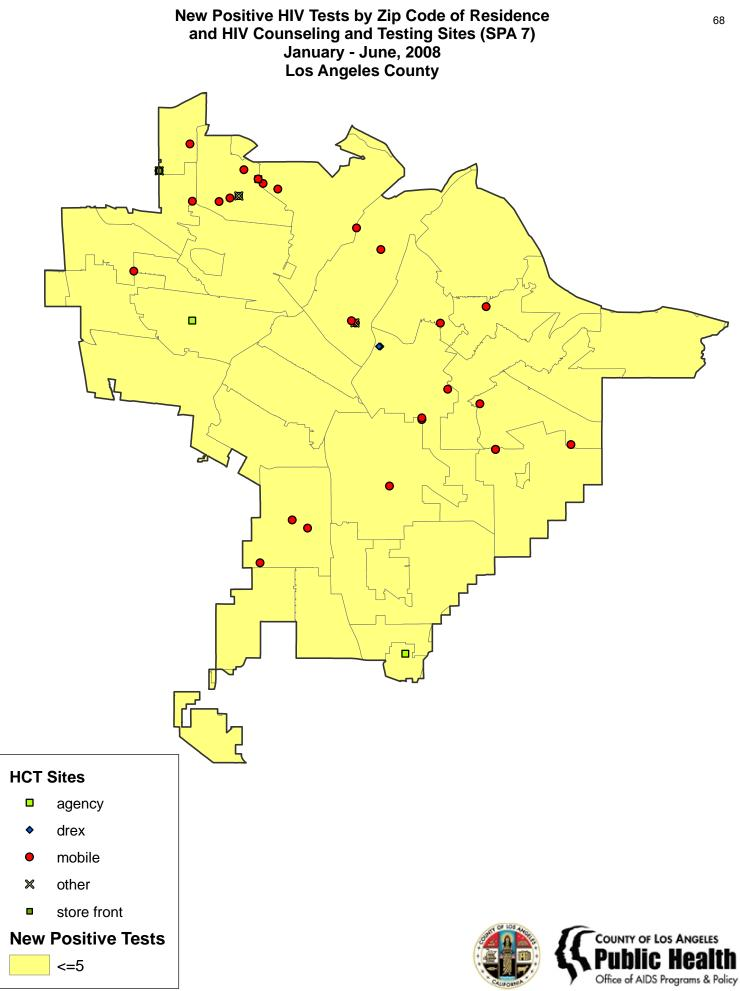


New Positive HIV Tests by Zip Code of Residence and HIV Counseling and Testing Sites (SPA 6) January - June, 2008 Los Angeles County



* New HIV Positive Tests reported by Zip Code of Residence

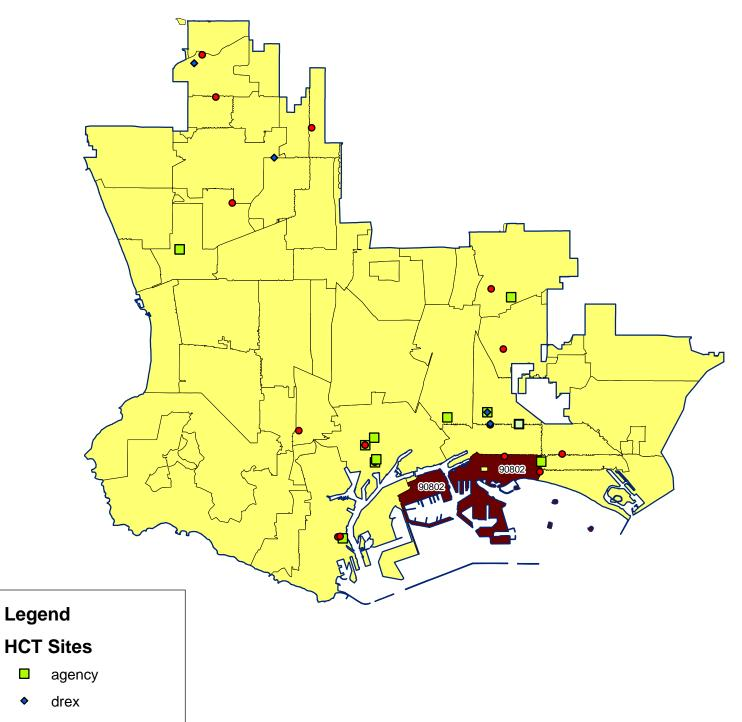




* New HIV Positive Tests reported by Zip Code of Residence

Source: HCT Data, January-June, 2008

New Positive HIV Tests by Zip Code of Residence and HIV Counseling and Testing Sites (SPA 8) Calendar Year 2007 Los Angeles County



mobile •

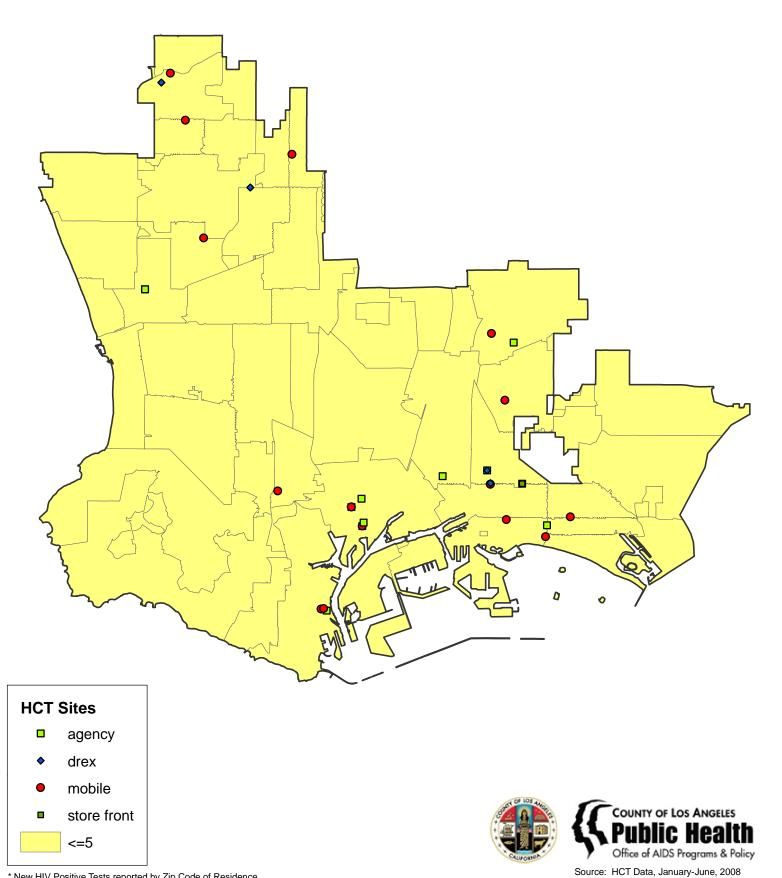
store front

New Positive Tests

< 5 > = 5



New Positive HIV Tests by Zip Code of Residence and HIV Counseling and Testing Sites (SPA 8) January - June, 2008 Los Angeles County



* New HIV Positive Tests reported by Zip Code of Residence

New Positive HIV Tests by Zip Code of Residence and HIV Counseling and Testing Sites, Supervisorial District 2 Calendar Year 2007

